Certified Course NY17008JJ Effective: 3/23/2017 Through: 12/31/2027

Flatliner 3 Mile

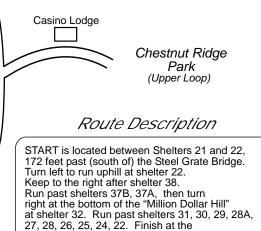
Chestnut Ridge Park Orchard Park, NY

Measured by Jeff John March 23, 2017 Distance: 3 Miles Calibration: NY15045JJ

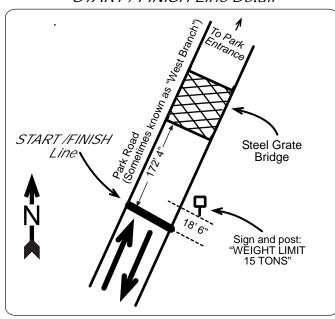
Course Notes

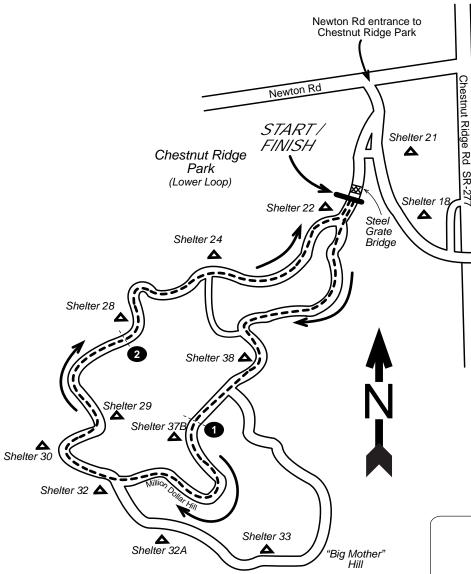
The paved roads in Chestnut Ridge Park present a challenge as there is virtually no signage and most roads are un-named.

The paved roads are lined with clearly labeled camping shelters. In the Lower Loop area the shelters are numbered from 18 through 40. The labeled shelters can serve as an aid to geographic orientation.



START / FINISH Line Detail





Mile Splits

START 172' 4" past (south of) steel grate bridge, and 18' 6" past (south of) the sign "Weight Limit 15 Tons", and 0.25 mile south of the Newton Rd entrance.

1 MILE On the "Million Dollar Hill" paved park road, and 195' before (north of) shelter # 37B.

2 MILE On the main paved park road and 90' before (south of) shelter # 28, and 129' past (north of) shelter # 27.

FINISH Same as the START.